

Listen or Try Hands-on Data Analysis

- Aircraft (*.iph) and HRRR Profile Comparison
 - Modify/combine the python code to compare aircraft ascent profile to HRRR profile.
 - Use NasaFile.py, iphex_plot.py, fetch_data.py
 - Open netCDF file in IDV and combine with HRRR
- Microphysical Algorithm Development
 - Modify/combine python code to overlay radar reflectivity composite image and aircraft flight track.
 - Use NasaFile.py, iphex_plot.py, fetch_data.py
 - Open netCDF file in IDV and combine with radar and/or satellite data.

Management of Data from Instrument Observations to Scientific Analysis

- Objective is to manage the production of data (observations) to enable meaningful scientific analysis.
 - Platform deployed (planned flight path) to obtain useful measurements for scientific analysis.
 - Instrument performance validated to be free of systematic errors (quality control).
 - Data sets reviewed by instrument experts (quality assurance)
 - Software used to collect, process and *analyze* measurements needs to be free from mistakes that affect scientific conclusions (open source and reproducible).
 - Data submitted to archive in structure (file and directory formats) that allow for easy visualization and analysis.

NASA Data Set Archive

ftp://gpm.nsstc.nasa.gov/gpm_validation/iphex/cloud_microphysics_C itation/UND_cloud_microphysics/data/QC_Processed/20140525_185917/2 014_05_25_18_59_17.iphex

Delene, David J. and M. Poellot, 2015: GPM Ground Validation UND Citation Cloud Microphysics IPHEX. Dataset available online [http://ghrc.nsstc.nasa.gov] from the NASA EOSDIS Global Hydrology Resource Center Distributed Active Archive Center Huntsville, Alabama, U.S.A. (39 Citation Research Aircraft (N555DS) Flights, 1 May - 15 June 2014)





Airborne Data Processing and Analysis (ADPAA) Software Package (http://sourceforge.net/projects/adpaa/)

- Independent, Open, and Freely Available
- GNU/GPL v3 Licensed (Only non-commercial use)
- Started in 2007, Version 2314 June 2014
- Approximately 227,981 Lines of Code (IDL, Perl, Bash, csh, FORTRAN, C, Python, etc.)
- Subversion (SVN) Source Code Management System
- Feature Requests, Bug Tracker, Forum and **Wiki**

Delene, D. J., et al. (2015), Airborne Data Processing and Analysis (Revision Version 2000), Source Forge, URL: http://sourceforge.net/projects/adpaa/, Retrieved January 18, 2015, DOI: 10.5281/zenodo.14053.

Delene, D. J., Airborne Data Processing and Analysis Software Package, Earth Science Informatics, 4(1), 29-44, 2011, URL: http://dx.doi.org/10.1007/s12145-010-0061-4, DOI: 10.1007/s12145-010-0061-4.

Data Processing

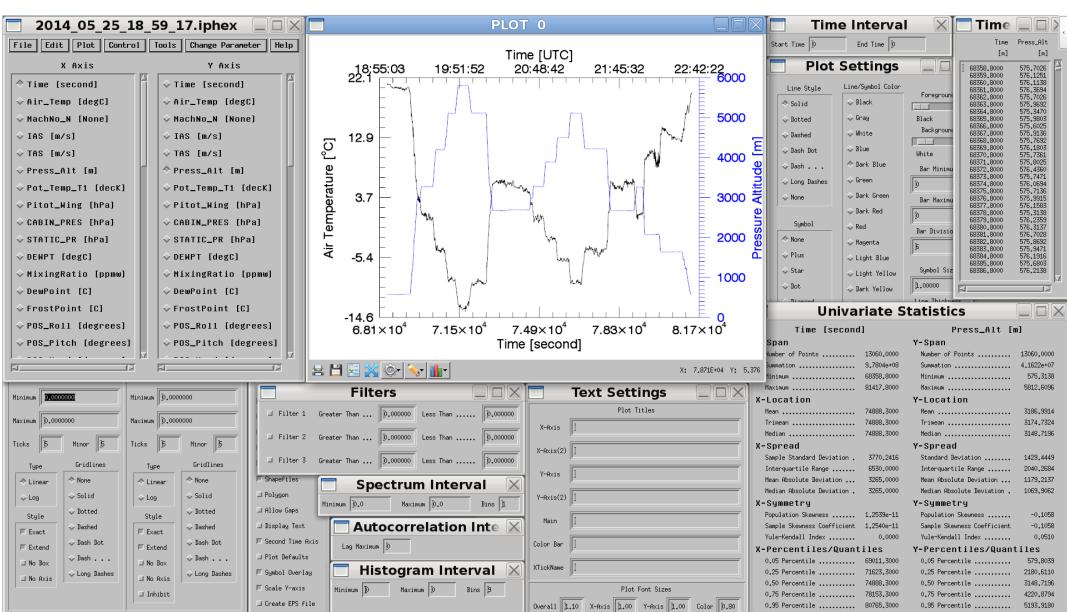
- Missing Values Codes
- Levels of Data Processing
 - Raw Recorded Data
 - Convert to Physical Units
 - Single Instrument Files
 - Combined Instrument Files
- Automatic Post-processing
- ASCII Meta-data Header

<pre>\$ process_all_iphex</pre>	
Processing the 14_05_25_18_59_17.sea file	
Creating 14_05_25_18_59_17.applanix.1Hz	
Creating 14_05_25_18_59_17.analog.1Hz	
Creating 14_05_25_18_59_17.counts.cdp.1Hz	
Processing the 14_05_25_18_59_17.analog.raw file	
Processing the 14_05_25_18_59_17.serial.GPS.raw file	
Creating the 14_05_25_18_59_17.physical.10Hz file	
Creating the 14_05_25_18_59_17.physical.1Hz file	
Processing the 14_05_25_18_59_17.physical.? file	
Creating 14_05_25_18_59_17.basicP1T1.1Hz	
Creating 14_05_25_18_59_17.basicP1T2.1Hz	
Creating 14_05_25_18_59_17.basicP2T1.1Hz	
Creating 14_05_25_18_59_17.basicP2T2.1Hz	
Creating 14_05_25_18_59_17.basic.10Hz	
Creating 14_05_25_18_59_17.basic.1HzDc	Done
Processing the 14_05_25_18_59_17.counts.pcasp.raw fileDo	Done
	Done
Processing the 14_05_25_18_59_17.counts.cdp.raw file	Done
Creating 14_05_25_18_59_17.king.raw	
Processing the 14_05_25_18_59_17.applanix.raw file	
Processing the 14_05_25_18_59_17.serial.cpc.raw fileDo	
Creating 14_05_25_18_59_17.angles.applanix.1Hz	Done
Creating 14_05_25_18_59_17.king.1Hz	Done
Creating 14_05_25_18_59_17.conc.cdp.1Hz	Done
Creating 14 05 25 18 59 17.hum.raw	Done
	Done
	Done
Creating 14_05_25_18_59_17.nevwc.raw file	Done
Creating 14_05_25_18_59_17.nevwc.1Hz	Done
Creating 14_05_25_18_59_17.cwc.csi.raw file	Done
Creating 14_05_25_18_59_17.serial.GPS.10sec	Done
Creating 14_05_25_18_59_17.REAL.winds.1Hz	
Creating 14 05 25 18 59 17.550nm.scat.raw	Done
Creating 14_05_25_18_59_17.conc_stp.pcasp.raw	
Creating 14_05_25_18_59_17.iphex file	Done

- Handles Synonymous and Asynchronous Data of any Frequency
- Creates Project Science Analysis File (i.e. 2014_05_25_18_59_17.iphex)

Data Set Quality Assurance

- Rapid Data Review by Instrument Scientist Expert(s)
- Total for Unrealistic Values Discovery




Quality Control

Process of conducting tests to ensure measurements are being made correctly and accurately.

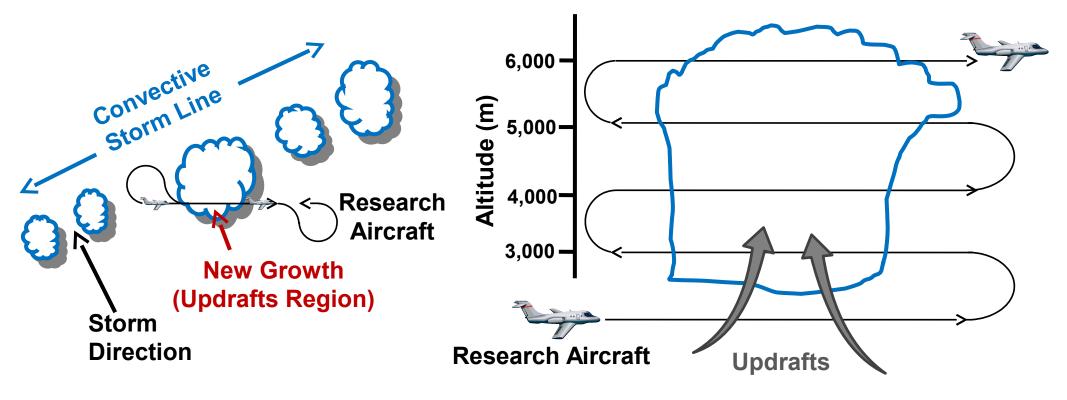
4000

Hand-held vacuum pump for leak testing aircraft instruments.



Operations Plan: Convective Clouds

- Sampling conducted at fixed speed of 160 knots IAS.
- Ascent and turns (90-270 degrees) conducted outside of cloud, and a constant altitude pass through cloud.
- Vertical climb rate is 500 ft/min.
- Penetration legs vary (1-20 min) depending on cloud.



Hands-on Data Analysis

- Aircraft (*.iph) and HRRR Profile Comparison
 - Modify/combine the python code to compare aircraft ascent profile to HRRR profile.
 - Use NasaFile.py, iphex_plot.py, fetch_data.py
 - Open netCDF file in IDV and combine with HRRR
- Microphysical Algorithm Development
 - Modify/combine python code to overlay radar reflectivity composite image and aircraft flight track.
 - Use NasaFile.py, iphex_plot.py, fetch_data.py
 - Open netCDF file in IDV and combine with radar and/or satellite data.

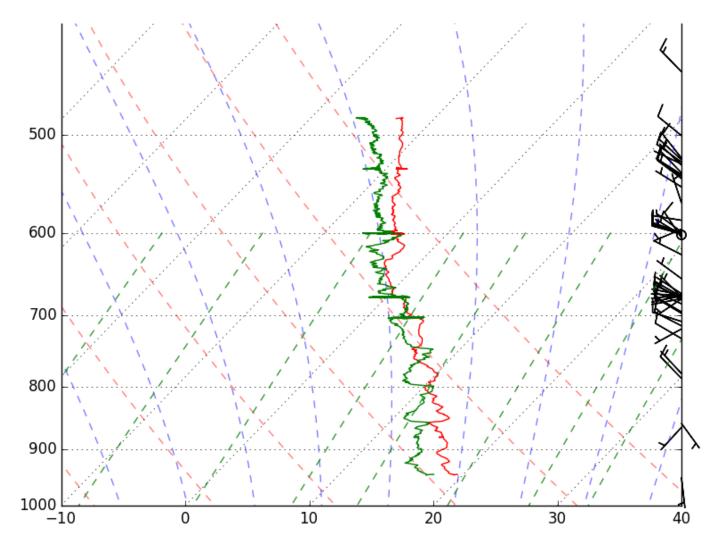
Comments on Scientific Data Management

- Mission planning and execution.
 Operational plans, Web, NASA Mission Tool, **IDV**
- Quick processing, visualization, and quality control.
 ADPAA, Wiki, Cplot, Cplot2, cloud, SVN, docker
- Quality assurance of data sets by scientists is required.
 Cplot, Cplot2
- Archive data sets containing raw, edit, and clean data files and quality control documentation.

– standard directories, NASA DAAC, **Ramadda**

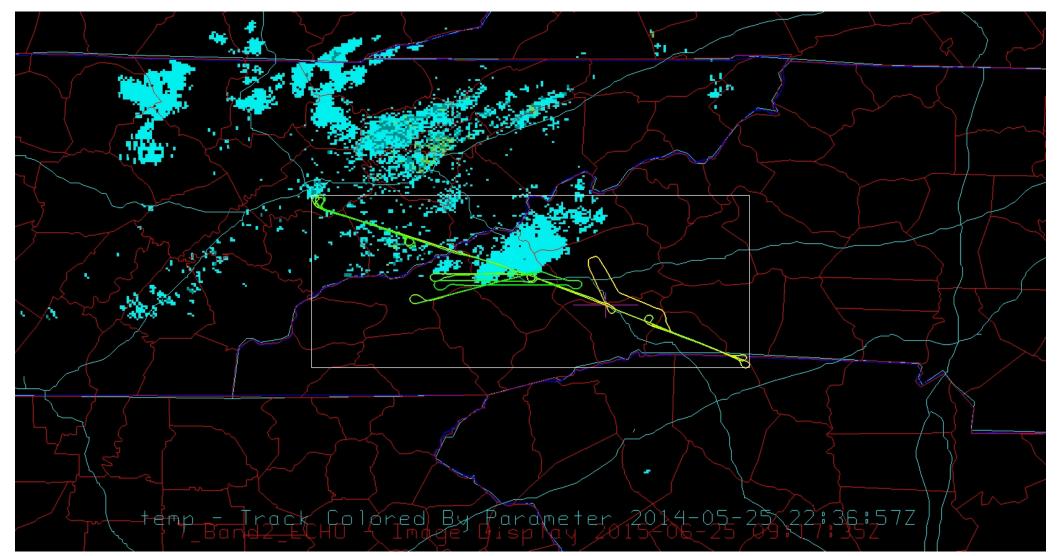
- Conduct analysis using documented file formats that include missing value codes and meta data.
 - ADPAA, Python, MetPY, siphon, IDV, Ramadda

Aircraft Sounding Plot /iphex_plot.py 2014_05_25_18_59_17.iphex



Use python and metpy to create profile plot. Use siphon to combine with recent HRRR data?

Radar and Aircraft Track Results ./create_CFnetCDFTrajectory.py



Use IDV combine flight track and recent radar composite image.